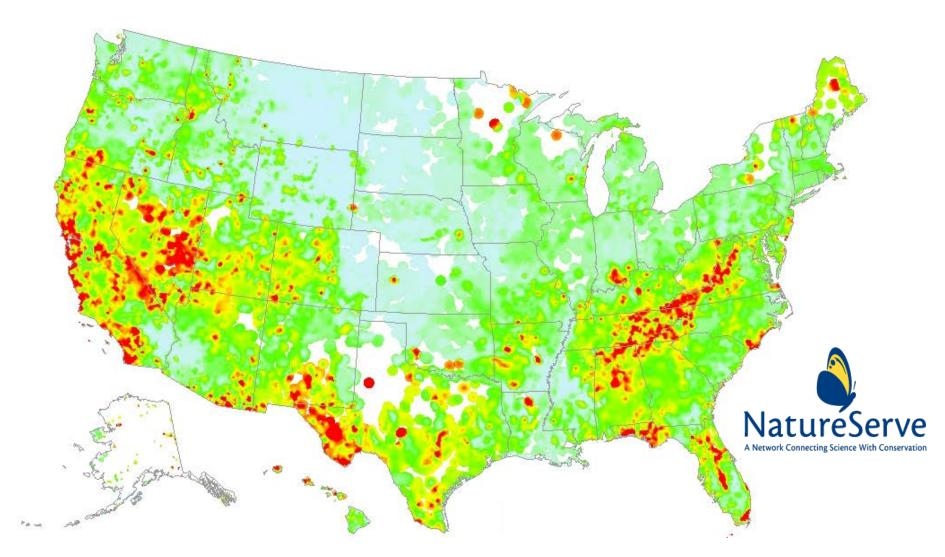
ESHA Determinations

- Analytical Process
- Rarity
- ESHA Delineation
 - Vegetation Communities
 - Plants
 - Animals
 - ESHA Considerations
- Buffering ESHA

NatureServe's Hotspots Map



Rarity-Weighted Richness of Critically Imperiled and Imperiled Species

California Rarity Hotspots



Humboldt Marten



Point Arena Mountain Beaver



Torrey Pine



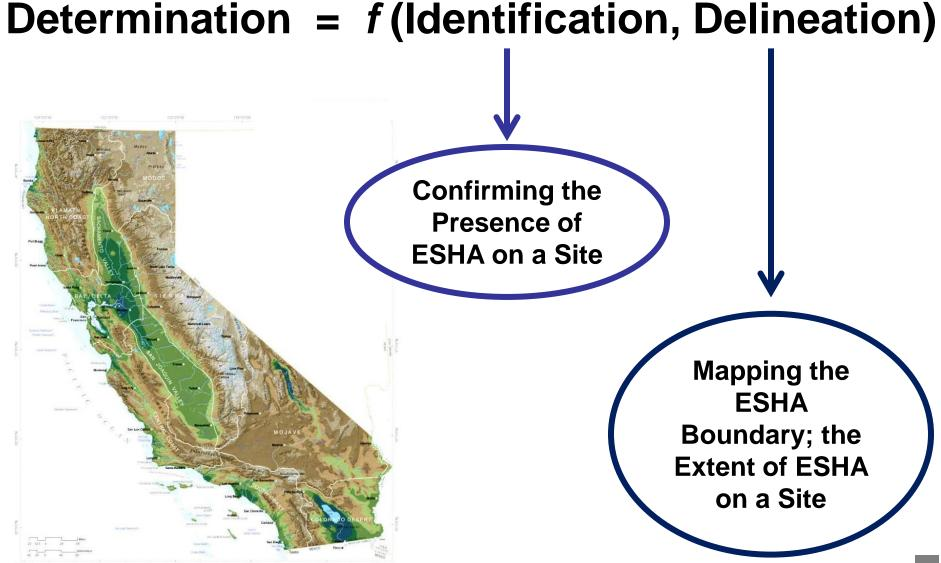
Checkerbloom



Ornate Shrew



ESHA Determination



Analytical Process



Coastal Analyst

- New Application
- Standard of Review
 - CA, LCP, PWP, LRDP...?
- Relevant Chapter 3 Policies
 Biological Resources?
- Staff Report



- Site Biological Reports
 - Comprehensive, Current?
 - CEQA / NEPA EIR, EIS, MND?
- CNDDB Search
- Aerial Photography
- Scientific Literature
 - Peer-Reviewed
 - White Papers
 - Books/Manuals
- Biological Experts
- Site Visits
- Technical Memoranda

Defining Vegetation Communities

"Holland"

State of California The Resources Agency DEPARTMENT OF FISH AND GAME

Preliminary Descriptions of the Terrestrial Natural Communities of California


Ъy

Robert F. Holland, Ph. D.

Vegetation Ecologist Nongame-Heritage Program Sacramento, CA 95814

October 1986

"Manual of California Vegetation"



Holland Delineation Example

Carpinteria Bluffs III Site

Coastal Wetland •	101 100 100 PM
Non-Native Species Coastal Sage Scrub	ALL AND
	のないのないのないと
Seasonal Pool State Project Sta Storm Water Channel Potential Wetland Features Project Sta Storm Water Channel Potential Wetland Features Project Sta Storm Water Channel Setback Coastal Wetlands State Coastal State State	3

MCV2 Delineation Example


Carpinteria Bluffs III Site



Approximate Project Boundary Arroyo Willow Thicket (0.23 acre, G4 S4) Brassica nigra & other Mustards (0.19 acre, NNI*) Bromus dlandrus (0.27 acre, NNI*) California Brittle Bush Scrub (0.91 acre, G4 S3) California Sagebrush Scrub (0.11 acre, G4 S4) California Sagebrush-Black Sage Scrub (0.31 acre, G4 S4) Cliff Aster (0.52 acre, NA***) Coyote Brush Scrub (6.88 acre, G5 S5) Unvegetated/Disturbed (4.16 acre, NA***) Ice Plant Mats (1.89 acre, NNI*) Lemonade Berry Scrub (0.12 acre, G3 S3) Menzle's Golden Bush Scrub (2.35 acre, G4? S4?) Mulefat Thickets (0.10 acre. G5 S5) Myoporum Groves (0.61 acre, NN"") Qualibush Scrub (3.23 acre, G4 S4)

Total Acreage: 21.88

"NNI= Non-Native Invasive ""NN= Non-Native ""NA= Not Applicable




CARPINTERIA BLUFFS AREA III Vegetation Map

Exhibit 1

GLENN LUKOS ASSOCIATES

<u>_____</u>____

Quantitative Sampling



How We Determine Rarity

- Global and State 1 3 Ranked Vegetation Communities (i.e. G1, G2, G3, S1, S2, S3)
- Global and State 1 3 Ranked Plant and Animal Species
- Federally Rare, Threatened, & Endangered Species
- State Rare, Threatened & Endangered Species
- Federal and State Proposed/Candidate Species
- California Native Plant Society "1B" and "2" Listed Species
- California Species of Special Concern
- California Fully Protected Species
- Habitats that Support Listed Species

Rare Vegetation Community

Southern Foredunes East End Broad Beach, Malibu, 2009

Rare Vegetation Community

Encelia californica Shrubland Alliance



California Sunflower Encelia californica

La Piedra State Beach, LA County, 2010

Rare Vegetation Community

Purple Needlegrass Grassland



Purple Needlegrass, Stipa pulchra

El Matador State Beach, LA County, 2010

Rare Natural Community

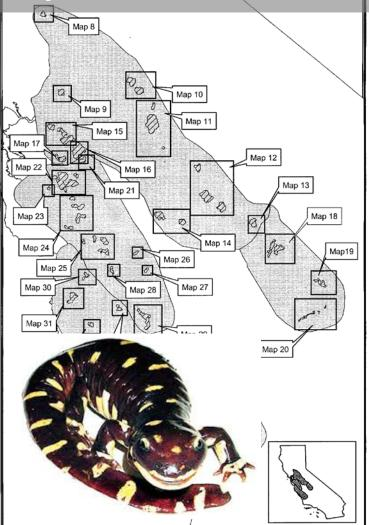
Vernal Pools 一 一 一 一 一 一 一 一 一 一 More Mesa, Santa Barbara (c. 2005)

Rare Plant and Animal Populations

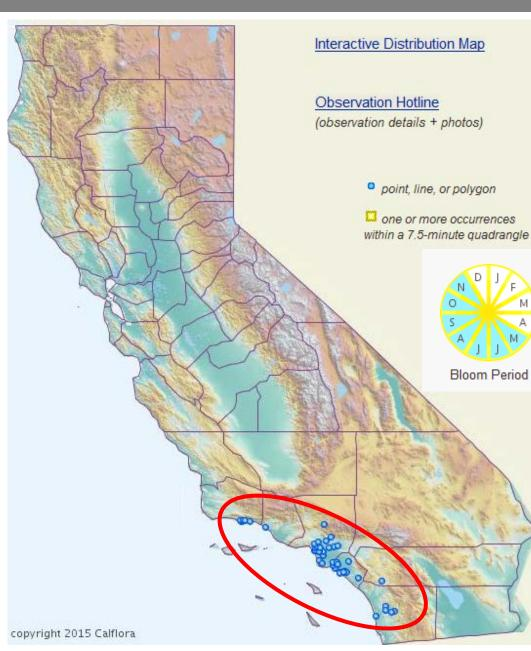
Coast Lily Lilium maritimum



Tiger Salamander *Ambystoma californiense*



Rare Annual Plant Populations



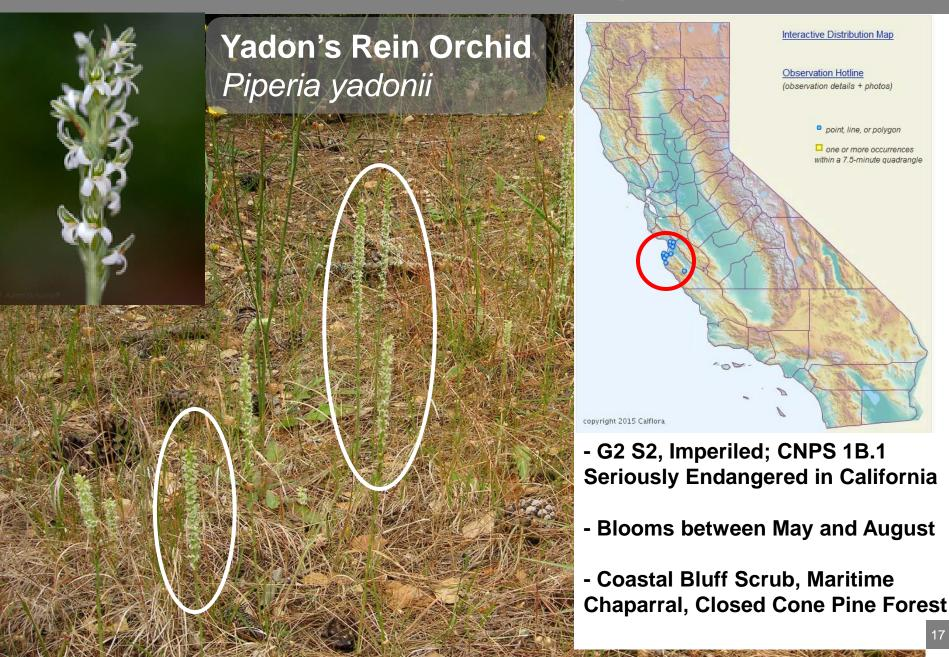
Southern Tarplant *Centromadia parryi ssp. autralis*



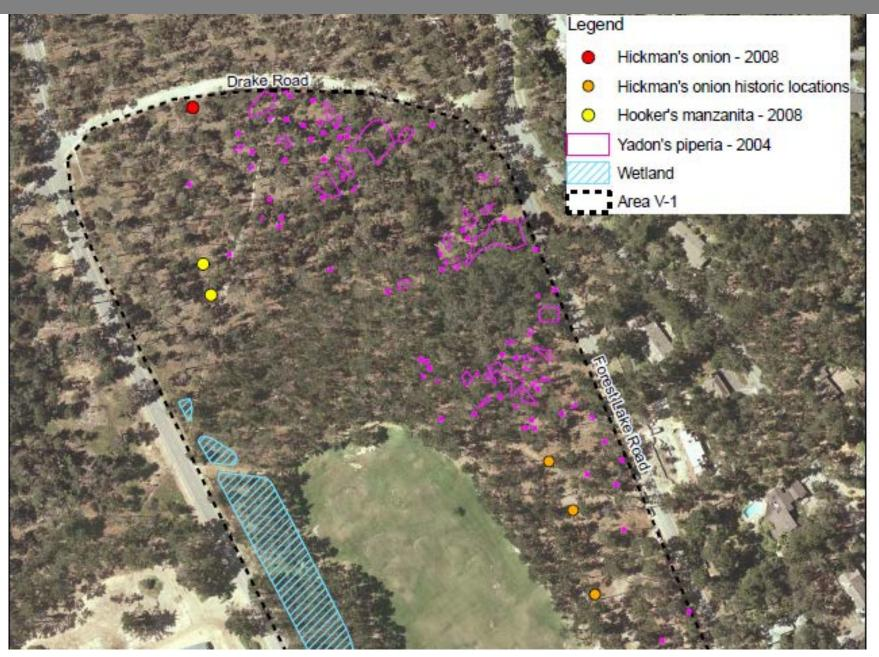
- S2, Imperiled; CNPS 1B.1 Seriously Endangered in California

- Blooms between May and November
- Facilitated by Natural Disturbance such as Flooding

Rare Perennial Plant Populations



Pebble Beach, California



Habitat that Supports Rare Animals

Smith's Blue Butterfly Euphilotes enoptes smithi





Obligate on:

Coastal Buckwheat Eriogonum parvifolium

Habitat that Supports Rare Animals

San Francisco Ducky Footed Woodrat Neotoma fuscipes annectens San Diego Wood Rat Neotoma lepida intermedia



Habitat that Supports Rare Animals

California Coastal Gnatcatcher Polioptila californica



Distinct Habitat Requirements Coastal Sage Scrub

Especially Valuable Habitat

Tree Stands Supporting Nesting Raptors



ESHA Considerations

Disturbance – Natural and Anthropogenic

Marblehead, San Clemente, 2006

ESHA Considerations



September 19, 2012 Before Mowing Ended January 29, 2014 After Mowing Stopped

Disturbance - Unpermitted Development

What is a Buffer?



Buffer Considerations

- **1. Scientific Literature**
- 2. Landscape Setting Urban, Rural, Zoning, Adjacent Uses?
- 3. Cumulative Impacts Build out Potential, Future Development Types?
- 4. Type of Development?
 - Noise
 - Lighting
 - Domestic Animals
 - Herbicides, Pesticides
 - Traffic