
## CHAPTER 5 <u>SANTA BARBARA COUNTY</u>

## Hollister Ranch Area to City of Carpinteria

In Santa Barbara County, a total of 4 vertical accessways have been recorded pursuant to Coastal Commission actions since 1973. Of those 4 accessways, 2 (or 50%) have been constructed and opened for public use; and 2 (50%) remain yet to be opened.

Accessways that are open and available to the public are shown in green; accessways closed or not yet opened are shown in red. For other notes on how to read graphics, see pg 6 of the Introduction.

Sailing off Santa Barbara Point, Santa Barbara County.



CALIFORNIA COASTAL COMMISSION Vertical Accessways Acquired by California Coastal Commission Actions 1973 - 2011

Santa Barbara County

Pg 80





Location of Vertical Accessways Acquired by the California Coastal Commission in Santa Barbara County:

Hollister Ranch Area - 1 site (closed)

City of Goleta - 1 site (open)

Santa Claus Lane Area - 1 site (closed)

City of Carpinteria - 1 site (open)

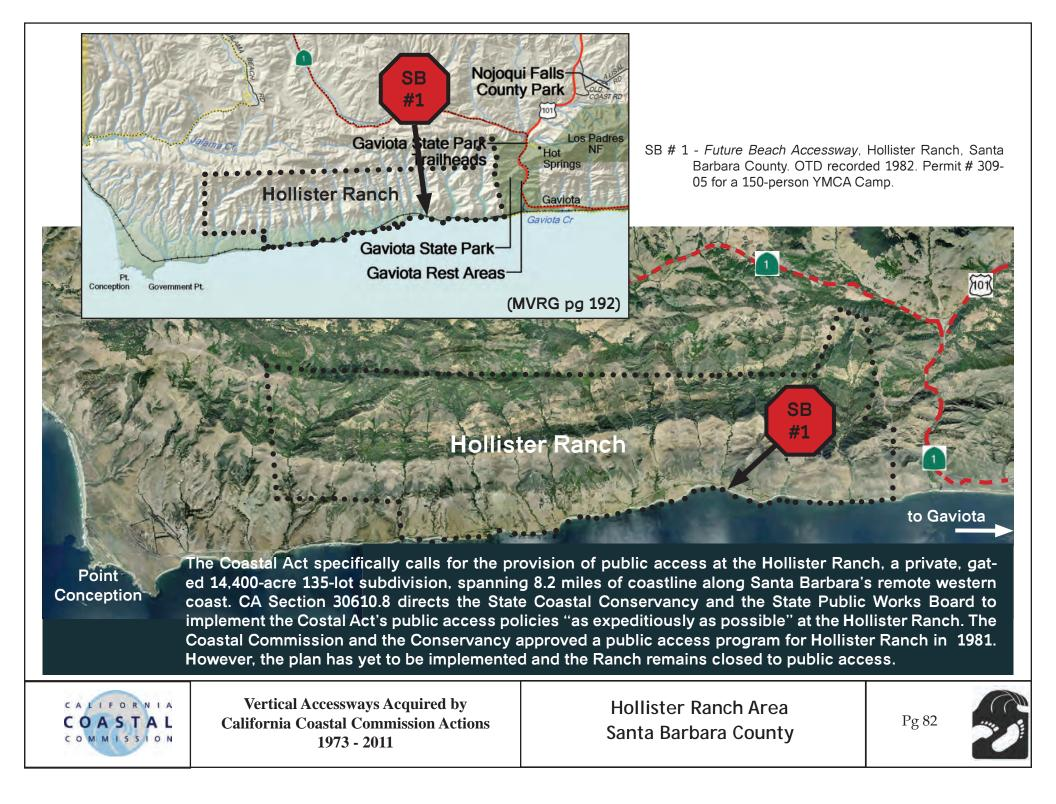
Santa Barbara County Map from the Commission's regional coastal access guide, Experience the California Coast: Beaches and Parks from Monterey to Ventura (pg 182). (Note: Maps used on the following pages to show the location of vertical accessways in Santa Barbara County are from this same regional guide, and are thus marked MVRG with the page number on which the map can be found in the guidebook.)

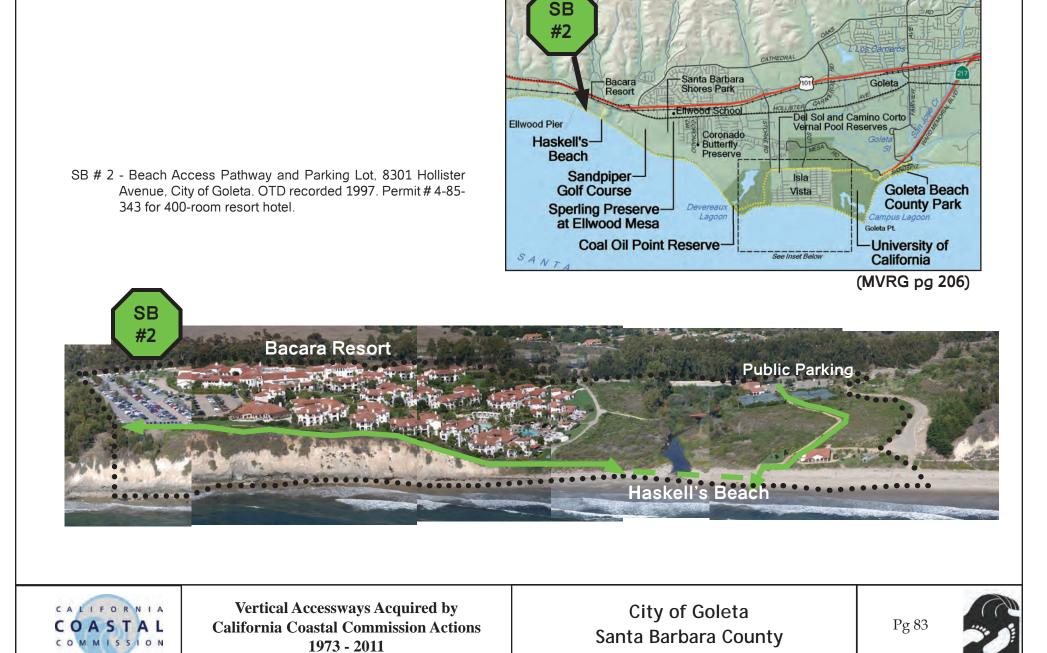
са L I F O R N I A С О А S Т А L с о м м I S S I O N Vertical Accessways Acquired by California Coastal Commission Actions 1973 - 2011

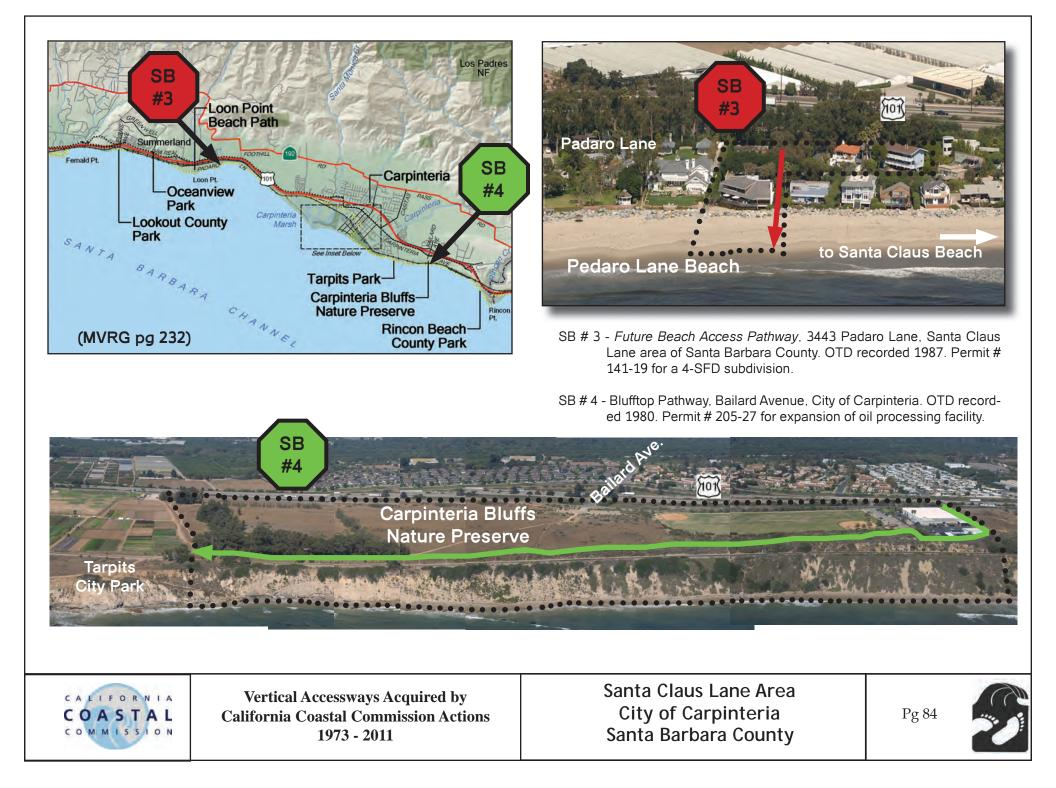
Santa Barbara County

Pg 81









This page left intentionally blank.





